

WORLD HERITAGE SITES IN UKRAINE A FUTURE HISTORIANS VIEW

BY 11-A

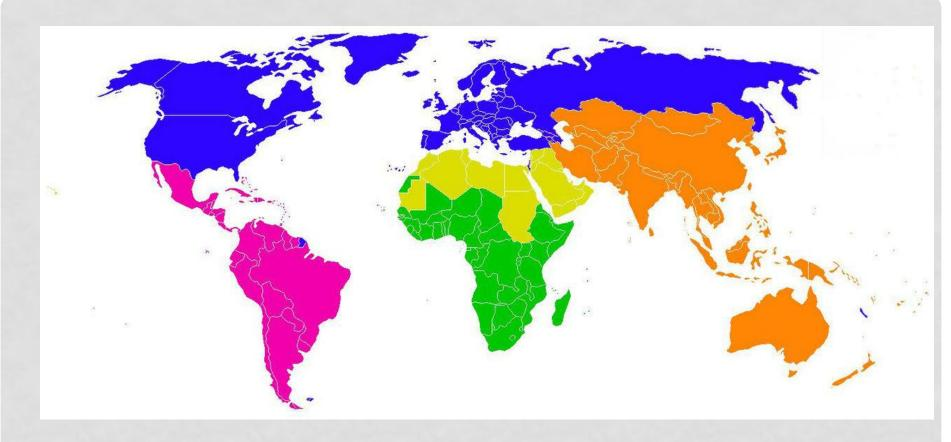


WORLD HERITAGE

World Heritage - outstanding cultural and natural values, which are considered the property of all mankind. These values are listed in the List of UNESCO.

List of **UNESCO** World Heritage sites in Ukraine as of 2015 has 7 items.





5 geographic regions defined by UNESCO:

- Europe and North America
- Asia and Oceania
- Arab countries
- Latin America and the Caribbean
- Africa




SAINT SOPHIA'S CATHEDRAL, KIEV

 Saint Sophia's Cathedral - Christian Cathedral in the center of Kyiv, Ukrainian monument of architecture, one of the few surviving buildings of Kievan Rus. This is the historical center of Kiev Metropolis.



SAINT SOPHIA'S CATHEDRAL






KIEV PECHERSK LAVRA

 Kiev Pechersk Lavra also known as the Kiev Monastery of the Caves, is a historic Orthodox Christian monastery which gave its name to one of the city districts where it is located in Kiev.



KIEV PECHERSK LAVRA





LVIV OLD TOWN

- Lviv Old Town is the historic centre of the city of Lviv, within the Lviv Oblast (province) in Ukraine, recognized as the State Historic-Architectural Sanctuary in 1975.
- Lviv is an outstanding example of the fusion of the architectural and artistic traditions of eastern Europe with those of Italy and Germany.





Streets



A street in the Old Town of Lviv



The complex of the Dormition Church is dominated by the 400-year-old Korniakt Tower

RESIDENCE OF BUKOVINIAN AND DALMATIAN METROPOLITANS

•The Residence of Bukovinian and Dalmatian Metropolitans in Chernivtsi, Ukraine was built between the years 1864 - 1882 to the designs of the Czech architect, Josef Hlávka. The Residence, whose buildings are now part of Chernivtsi University, was declared a UNESCO World Heritage Site in 2011.



Metropolitans wing



Hlávka monument

Monastery wing

STRUVE GEODETIC ARC

- The Struve Geodetic Arc is a chain of survey triangulations stretching from Hammerfest in Norway to the Black Sea.
- Measurement of the triangulation chain comprises 258 main triangles and 265 geodetic vertices. The northernmost point is located near Hammerfest in Norway and the southernmost point near the Black Sea in Ukraine. This inscription is located in ten countries, the most of any UNESCO World Heritage

Map of the Struve Geodetic Arc where red points identify the World Heritage Sites.



Tartu Old Observatory, the first point of the arc.



ANCIENT CITY OF TAURIC CHERSONESE AND ITS CHORA

- Chersonesus in medieval Greek contracted to Cherson is an ancient Greek colony founded approximately 2,500 years ago in the southwestern part of the Crimean Peninsula. The colony was established in the 6th century BC by settlers from Heraclea Pontica.
- The ancient city is located on the shore of the <u>Black</u> <u>Sea</u> at the outskirts of <u>Sevastopol</u> on the <u>Crimean</u> Peninsula, where it is referred to as *Khersones*.

CHERSONESUS



The 1935 Basilica





The bell of Chersonesos

